4 Year Crop History

Owner/Operator: Date:

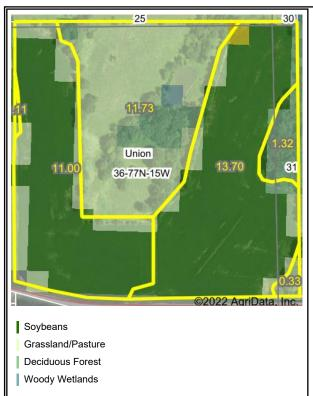
Address: Farm Name:

Address: Field ID:

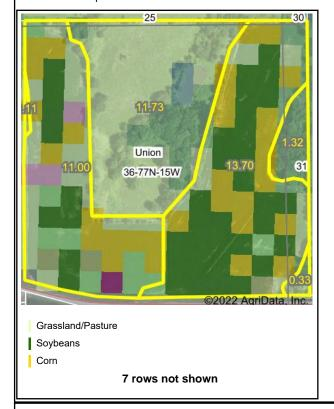
Phone: Acct. #:

Crop Year:

Crop Year:



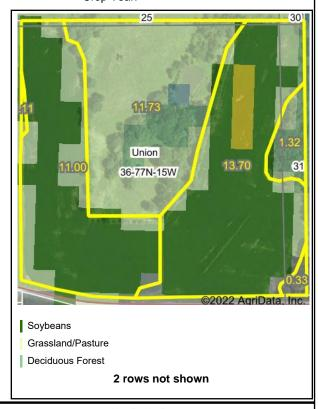
Crop Year:



Union
36-77N-15W
13.70
31

Corn
Grassland/Pasture
Deciduous Forest
4 rows not shown

Crop Year:



Map Center: 41° 26' 8.7, -92° 31' 46.76

State: IA County: Mahaska

Legal: 36-77N-15W Twnshp: Union
ield borders provided by Earm Service Agency as of 5/21/2008. Crop data provided by USDA National Agricultural Statistics Se



